

Manitou Annexation Community Meeting

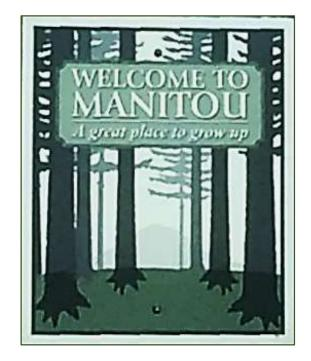
City of Tacoma + Pierce County

June 30, 2021, 5:00 p.m.

••• Agenda



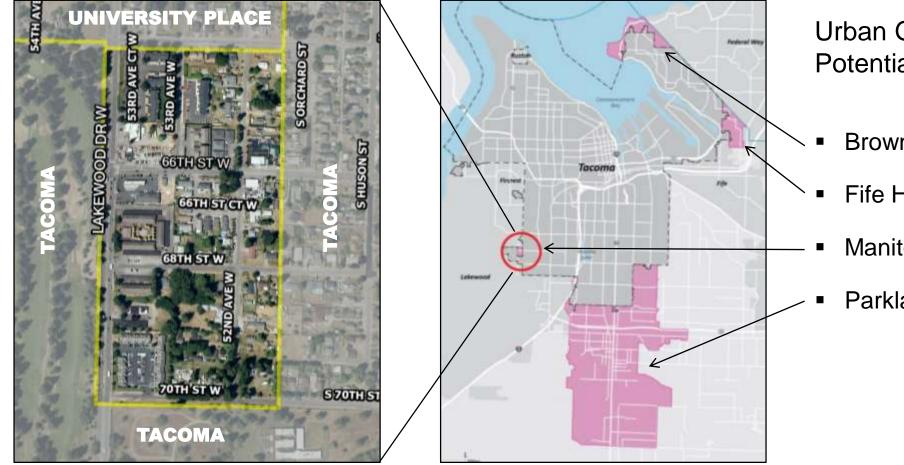
2



- Introduction
- Review Status and Next Steps
- Questions and Comments

Area of Applicability





Urban Growth Areas / Potential Annexation Areas:

- **Browns Point / Dash Point**
- Fife Heights
- Manitou
- Parkland / Spanaway

Manitou Area – Snapshot





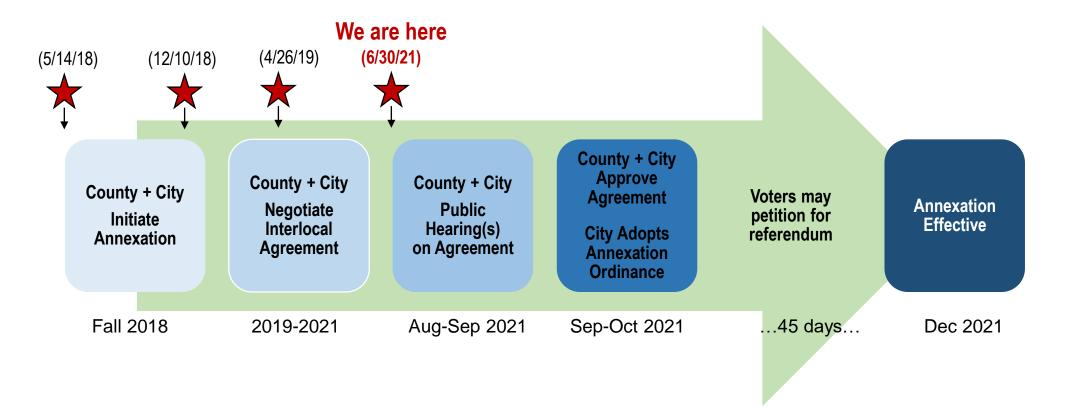
- Size (acres): 37 (0.1% of Tacoma)
- Population: 425 (0.2% of Tacoma)
- Parcels: 97
- Households: 197
- Businesses: 26
- Traffic Lights:
- Streets: 3.5 Lane Miles
- Land Uses: Residential and Commercial

1



Process and Timeline







••• What Would Change?



Changes:

- Local Government Administration
- Police and Fire
- Taxes and Fees
- Utility Services and Fees
- Roads and Traffic Controls
- Land Use and Zoning
- Addresses

No Changes:

- Schools
- Providers for Electricity, Natural Gas, Water, and for Solid Waste (for 7 years)

New Services:

- Elected Representative (City Council District 5)
- Neighborhood Council Program (South Tacoma NC)
- Tacoma Public Library (South Tacoma Branch)
- Customer Support Center (TacomaFIRST 311)



Fiscal Impacts – Property Owners

Generally speaking.....

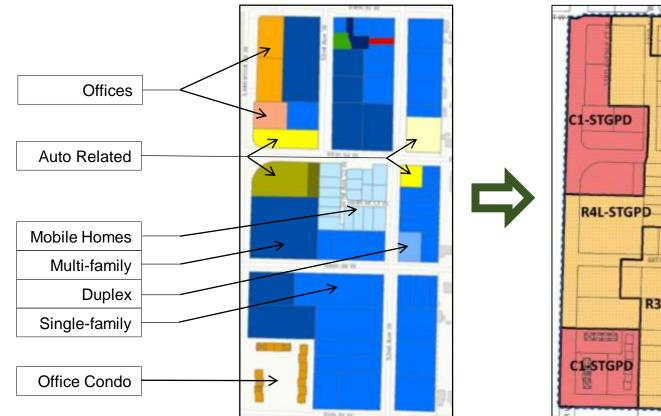
- Property Tax
- Water
- Solid Waste
- Electricity
- Natural Gas
- Sewer
- Stormwater
- Business License Fee
- Business & Occupation Tax
- Sales Tax

Property Tax Comparison (\$)					
Land Use Type	2018 Taxable Value (median)	2018 Tax (current)	2018 Tax (If annexed)	Difference	
Single family	240,400	3,899	3,789	(110)	
Multi-family (Apts)	1,245,900	20,207	19,638	(569)	
Mobile Home	68,300	1,108	1,077	(31)	
Office Condo	277,500	4,501	4,374	(127)	
Commercial	423,000	6,861	6,667	(193)	

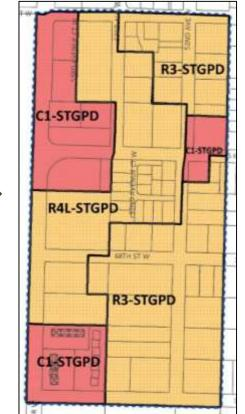
Land Use and Zoning



Existing



Planned



C-1	Neighborhood Commercial		
R-3	Two-Family Residential		
R-4L	Low Density Multi-Family		
STGPD	South Tacoma Groundwater Protection District Overlay		

The Rationale

- Reflect existing land uses ٠
- Preserve residential characters ٠
- Allow development opportunities ٠
- Compatible with surrounding neighborhood ٠
- Consistent with previously adopted scheme ٠

(Pierce County Designation: "Mixed-Use District")

(Adopted by City Council, per Ord. #28609, 09/24/19)

••• Interlocal Agreement



- Method of Annexation Interlocal Agreement (RCW 35.13.470(1))
- The ILA governs the proceeding of annexation, and includes a Memorandum of Understanding (MOU).
- The MOU sets forth the transition of services, and includes the following major sections:
 - Annexation Area
 - Service Providers Schools, Libraries, Water, Power, Natural Gas, Fire, Police, Permitting, Solid Waste, Sewer, Stormwater, and Roads
 - Criminal Justice Services
 - Building and Land Use Permitting
 - Code Enforcement
 - Sewer and Stormwater
 - Road Funds
 - Transfer of Documents
 - General Provisions

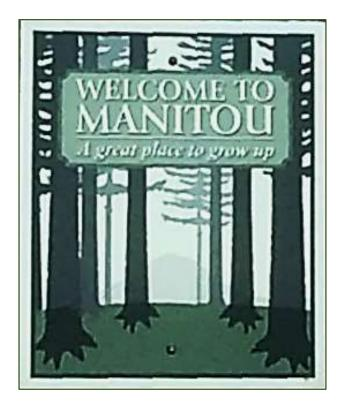
City + County to conduct public hearings on the ILA (dates TBD). To review the draft ILA, visit: www.cityoftacoma.org/Manitou

••• Next Steps



10

Date	Activity	
Aug-Sep 2021	County Council and City Council Public Hearings on ILA	
Sep-Oct 2021	City Council Adoption of ILA and Annexation Ordinance	
Oct-Nov 2021	Notice to State, Utilities and Stakeholders	
Dec 2021	Annexation Effective	



••• Partnership





	Websites	Staff Contacts
City	www.cityoftacoma.org/Manitou	Lihuang Wung, <u>Iwung@cityoftacoma.org</u>
County	www.piercecountywa.org/Annexation	Dan Cardwell, dan.cardwell@piercecountywa.gov